

# Landmark Planning

Section 1: Residential Planning Applications				
	Alterations and Minor New Builds	0 applications within 50m		
<b>iii iii</b>	<b>New Build</b> up to 10 dwellings	0 applications within 250m		
	<b>New Build</b> 10 to 50 dwellings	0 applications within 250m		
	Unclassified	0 applications within 250m		
	<b>New Build</b> over 50 dwellings	6 applications within 750m		
Section 1: Non-residential Planning Applications				
Section	1: Non-residential Planning Appl	ications		
Section	1: Non-residential Planning Appl	ications 0 applications within 100m		
	Small	0 applications within 100m		
	Small Unclassified	<ul><li>0 applications within 100m</li><li>0 applications within 250m</li></ul>		
	Small Unclassified Medium	<ul> <li>0 applications within 100m</li> <li>0 applications within 250m</li> <li>0 applications within 250m</li> </ul>		

The report is issued for the property described as: 99, Willowbourne FLEET GU51 5BP

Report Reference: **250830734\_1\_1** 

National Grid Reference: 479280 154630

Customer Reference: Planning with polygons

Report Date: 24 December 2020

### **CONTACT DETAILS**

If you require assistance please contact our customer services team on: 0844 844 9966

or by email at: helpdesk@landmark.co.uk





## Contents

Aerial Photograph	02
Section 1 - Planning Application	c
Section 1 - Flamming Application	5
Understanding this section	03
Useful Information	05
Section 1b - Residential Planning Application	s Map
Section 1b Map	06
New Build (Over 50 dwellings)	07
Section 1d - Non-residential Planning Applica	ations
Section 1d Map	09
Medium	None Found
Large	10
Section 2 - Land Use Designation	าร
Understanding This Section	12
Useful Information	13
Section 2a - Housing and Community	
Section 2a Map	None Found
Housing and Communities	16
Section 2b - Business and Economy	
Business and Economy Map	None Found
Business and Economy	None Found
Section 2c - Resources and Waste	
Resources and Waste Map	None Found
Minerals and Waste	None Found

Section 2d - Transport Infrastructure

Section 2e - Heritage and Open Environment

18

19

Transport Infrastructure Map

Transport and Infrastructure

Section 2e Map

Heritage and Open Environment	20
Section 2f - Other Sites	
Section 2f Map	23
Other Sites	24
Section 3 - Your Neighbourhood	
Understanding This Section	
Section 3a - Rights of Way	27
Section 3b - Housing	28
Section 3c - Population	29
Section 3d - Education	
Education Map England	30
Educational Institutions	31
Section 3e - Amenities	
Where is the nearest?	32
Facilities In The Local Area	32
Useful Information and Contacts	
Consumer Protection	36

# Site Location



## Aerial Photograph

The photograph below shows the location of this report.



## **Planning Applications**

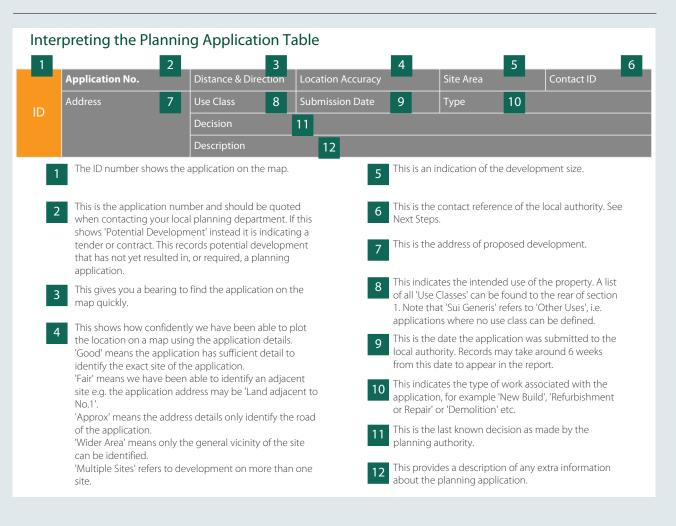
## Section 1



## **Understanding This Section**

Development in the UK is controlled by the government's planning legislation, which is regulated and enforced by your local authority planning department. In Section 1 of this report, we have included planning applications submitted within the last 7 years in your local area to inform you of current or future developments that could influence your enjoyment and use of the property. This report is an overview of the area, and you should further investigate any applications that could affect you.

Whether Landmark are able to display a point or a polygon for each large planning application record, is limited by: the presence or absence of the planning application having been made available online; the availability/accessibility of the plan on the Local Authority website; and Landmark's ability at a point in time to capture the record. Landmark do not hold polygon information for all large planning applications. Small applications will be represented by a point, although a limited number may be presented as a polygon.



## **Planning Applications**

## Section 1

Applications are often submitted with imprecise or incomplete address details and because of this the locations we use may not always represent a development site's full extent. We endeavour to position applications in the most appropriate location we can, using the address details available to us. If nearby development is likely to significantly influence your choice to purchase the property we would recommend you use this report as a starting point for more extensive investigations.

### Next Steps

If you would like further information about a particular planning application please contact the relevant planning authority and quote the application reference. Alternatively you can search for the application within the local authority's online planning database. The authority's details can be found by cross referencing the Contact ID in the application details with the 'Useful Contacts' section at the back of the report.

For help with the report contact our Customer Services Team on 0844 844 9966 or email helpdesk@landmark.co.uk

## **Planning Applications**

## Section 1



### **Useful Information**

A planning permission is an approval from your local authority allowing you to carry out some form of development or change to property or land. You apply to your local authority to obtain this permission.

### Is Planning Permission needed?

Most changes will require planning permission from your local authority but some forms of development may fall within 'permitted development rights' and not require planning permission. The types of development allowed under these rights can depend on your local authority and additional factors such as whether the property is in a conservation area or national park. Common types of permitted development are small alterations and minor extensions to residential dwellings. Information about the types of development allowed under your permitted development rights is available from the Planning Portal (details below) or from your local planning authority (see the Contacts page).

If you are considering any development it is advisable to contact your local planning authority to check if planning permission is required for the intended works. Your local planning authority may also have a useful duty planner service or provide pre-application advice, although there could be a charge for this.

### Applying for Permission

If planning permission is required an application is made to the local planning authority. The type of application and supporting information required will depend on the scale of works proposed.

Once an application has been made the local authority may notify relevant parties, such as immediate neighbours, and the application may be advertised locally for a consultation period. Public comments can then be made on the application for consideration by the local planning authority.

### **Planning Decisions**

A planning officer will consider the application and any supporting information and make a recommendation for approval or refusal. Depending on the type of application the final decision may be made by the officer through 'delegated powers', or the information could be passed to a planning committee.

The local authority will explain the reasons for refusing any applications. The applicant could then choose to re-submit the application with amendments. The result can also be appealed through the planning inspectorate, however this can be a complicated and costly procedure and would not normally be undertaken without obtaining further professional guidance. Consequently, where an application is listed in this report as refused it may later be granted on appeal. Therefore if an application within this report concerns you we would strongly advise you to find out more from your local planning authority.

Planning applications are usually decided within 8 weeks of the application date, although this can be extended to 13 weeks where the application is large or complex. Unless acted upon a planning permission will lapse after either 3 or 5 years, depending on whether it is an 'outline' or 'full' (sometimes called 'detail') application.

#### Helpful Resources

http://www.planningportal.gov.uk - The Planning Portal is the governmental planning information website. You can access guides about the planning system and also submit applications through this website.

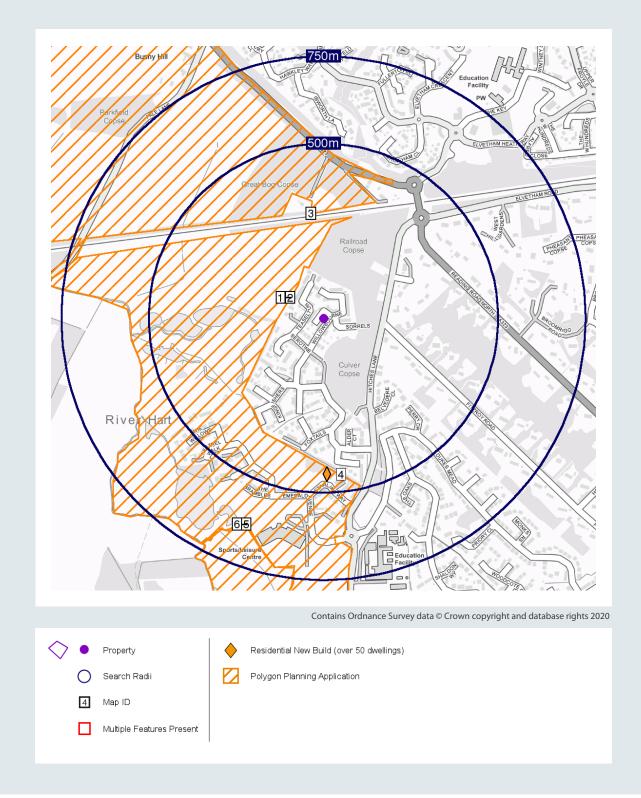
## **Residential Planning Applications**

## Section 1b



## Section 1b: Planning Applications Map

The map below shows the location of new build developments over 50 dwellings within 750m. Details of these applications are listed in the tables that follow.



# **Residential Planning Applications**

## Section 1b

## New Build Developments (over 50 Dwellings within 750m)

The records below show applications for new residential developments over 50 dwellings, recorded within a single application.

	Application No.	Distance & Direction	Location Accuracy	Site Area	Contact ID
ID	Address	Use Class	Submission Date	Туре	
U		Decision			
		Description			
	13/02513/MAJOR	113m NW	Wider Area	473200m <sup>2</sup>	1
	Edenbrook	C3	4th December 2013	New Build	
1	Hitches Lane, Fleet Hampshire, GU13	Outline application gran	nted		
			he erection of 193 dwellings, inclu tches Lane Country Park, plus assoc		
	15/00154/MAJOR	113m NW	Good	473200m <sup>2</sup>	1
	Edenbrook, Hitches Lane	C3	21st January 2015	New Build	
2	Fleet, Hampshire GU51 5DQ	Application granted			
		Reserved Matters Application for the provision of 143 dwellings, including 27 affordable, extension to Hitches Lane Country Park with associated infrastructure and landscaping works. Outline application - 13/02513/MAJOR			
	16/03129/OUT	302m N	Good	593000m <sup>2</sup>	1
	Pale Lane Farm, Pale Lane	C3	21st November 2016	New Build	
3	Hartley Wintney Hook, Hampshire, RG27 8BA	Outline application app	eal dismissed		
		Outline application for the development of up to 700 residential dwellings, site for primary school and local centre, together with associated vehicular, pedestrian and cycle access, drainage, landscape works and provision of general open space. Full details for the provision of Suitable Alternative Natural Greenspace and means of access.			
	17/00372/FUL	448m S	Good	351700m <sup>2</sup>	1
	Edenbrook, Hitches Lane	C3	15th February 2017	New Build	
	Fleet, Hampshire GU51 5SP	Detail application granted			
		(Phase 3-7) Full application for the provision of 141 dwellings (9x 1-bed, 32x 2-bed, 59x 3-bed, 33x 4-bed, 8 5-bed), including 24 affordable, with associated access, parking and landscaping works (including works to Hitches Lane Country Park).			
	14/01387/MAJOR	631m S	Good	370000m <sup>2</sup>	1
	Hitches Lane	СЗ	3rd July 2014	New Build	
5	Fleet, Hampshire GU15 5JA	Outline application refu	sed		
		pedestrian and cycle ac	up to 423 residential dwellings and cess, drainage and landscape work n of country park & Sang as an exter	s including provision of p	oublic open space and

# **Residential Planning Applications**

## Section 1b

	Application No.	Distance & Direction	Location Accuracy	Site Area	Contact ID	
ID	Address	Use Class	Submission Date	Туре		
U		Decision				
		Description				
	16/01651/OUT	631m S	Good	370000m <sup>2</sup>	1	
	Land North of Netherhouse	C3	24th June 2016	New Build		
6	Copse Hitches Lane	Outline application gran	ne application granted			
	Fleet, Hampshire, GU51 5SP	pedestrian and cycle ac	up to 423 residential dwellings and cess, drainage and landscape work n of country park/SANG as an exter	s, including provision of p	public open space and	

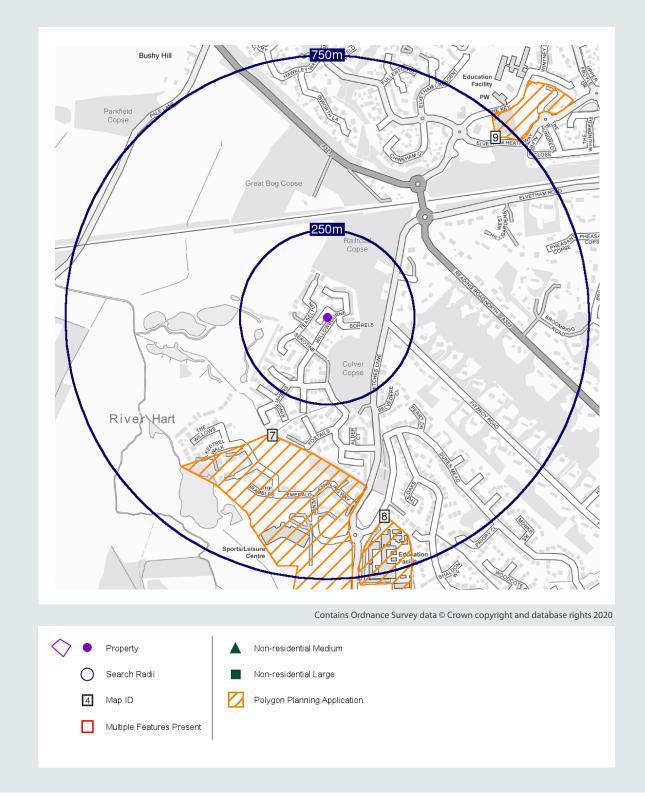
## Non-residential Planning Applications

## Section 1d



### Section 1d : Planning Applications Map

The map below shows the location of medium non-residential planning applications within 250m and large non-residential planning applications within 750m of the property. Details of these applications are listed in the tables that follow.



# Non-residential Planning Applications



## Large Non-residential Developments (within 750m)

The records below relate to large non-residential applications for example, schools, large offices and retail developments. These applications generally have a total floor area of over 1500m<sup>2</sup>.

	Application No.	Distance & Direction	Location Accuracy	Site Area	Contact
ID	Address	Use Class	Submission Date	Туре	
		Decision			
		Description			
	15/00392/REM	372m SW	Good	Not Supplied	1
	Edenbrook Leisure Centre	D2	17th February 2015	New Build	
	Hitches Lane Fleet, Hampshire, GU51 5SW	Reserved matters grant	ed		
7		Reserved Matters application pursuant to planning permission 13/02513/MAJOR for: 'Outline application for the erection of 193 dwellings, including 50 extra care flats, leisure centre and sports pitches, extension to Hitches Lane Country Park, plus associated parking, access, highways, infrastructure and landscaping works' for the provision of a new build leisure centre, with 4No. 5-a-side all weather pitches, 1No. floodlit 3G football pitch, 2No. Junior turfed football pitches and ancillary car park and landscaping			
	13/02411/HCCRG3	595m S	Good	15705m <sup>2</sup>	1
	Hitches Lane	D1	13th November 2013	Extension	
8	FLEET, Hampshire GU51 5JA	Application granted			
			on to calthorpe park school includi nd associated landscaping works a		
	17/02919/FUL	706m NE	Good	18000m <sup>2</sup>	1
	Morrisons	A1/A3/A4/A5	15th December 2017	Extension	,I
9	Elvetham Heath Way Fleet, Hampshire, GU51 1GY	Detail application grant	ed		
		Proposed extension to	existing supermarket including alte	rations to the existing ca	r park

# **Useful Information**

## Section 1e



### **Use Class Table**

The following table shows the Use Class codes used in Section 1: Planning Applications.

Use Class	Category Description	Notes
A1	Shops	General Retail
A2	Financial and Professional Services	e.g. banks, estate agents etc.
A3	Restaurants and Cafes	
A4	Drinking Establishments	Pubs/wine bars (not nightclubs)
A5	Hot Food Takeaways	
B1	Business	Offices etc. (not those that fall within A2 e.g. Estate Agents)
B2	General Industry	
B8	Storage or Distribution	Warehouses etc.
C1	Hotels	
C2	Residential Institutions	Hospitals, nursing homes, boarding schools
C2(a)	Secure Residential Institutions	Prisons, young offenders institutes etc.
C3	Dwelling Houses	
C4	Houses in Multiple Occupation	Small shared houses occupied by between 3 and 6 unrelated individuals, as their only or main residence, who share basic amenties such as a kitchen or bathroom
D1	Non Residential Institutions	Schools, museums, libraries etc.
D2	Assembly and Leisure	Cinemas, music and concert halls, swimming pools etc.
Sui Generis		Anything not falling into the above, e.g. petrol stations, nightclubs, taxi business, amusements etc.

## Section 2



## **Understanding This Section**

Each local authority will produce a series of development plans which outline the desired approach to land use and development for the area. These plans provide an indication of what types of development the local authority might encourage or restrict in the future. In Section 2 we have considered the maps included in development plans and summarised the key designations that apply to your area. You should consider how these could affect you and your property.

### Section Overview

We have organised the designations and any related policies into key themes. Each section will show the areas designated on mapping within the development plan and provide details of the document and policy that can be researched for further details.

Some of the information we gather is not mapped as the quality or scale of the source mapping means we are unable to accurately plot these features. These are usually area wide policies or sites captured from general indicative diagrams. These will be shown in the tables as 'Not Mapped', however we will provide as much information as we can gather.

Some designations may be captured from the mapping within development plans and not have an associated policy. These will be shown with 'No Associated Policy'. We provide as much information as we can gather from the mapping.



#### Section 2a: Housing and Community

For example, policies relating to Housing, Recreation and Education.



### Section 2b: Business and Economy

For example, policies relating to Industry, Tourism and Retail.



#### Section 2c: Resources and Waste

For example, policies relating to Water, Energy and Minerals.



## Section 2d: Transport Infrastructure

For example, policies relating to Roads, Rail and Public Transport



### Section 2e: Heritage and Open Environment

For example, policies relating to Green Belt, Conservation and Historic Sites.



#### Section 2f: Other Sites

For example, policies relating to Mixed Usage Sites and Military Installations.

#### Next Steps

You can find further information about a policy or designation within the associated development plan. The 'Summary of Development Plans in Your Area' page will help you find the document you need.

Each section will provide details of the relevant document, policy (if applicable) and map the information was captured from. The policy number will confirm where in the local authority document further detailed information is available. If, following this, you would like further clarification please contact the relevant authority.

For help with the report contact our Customer Services team on 0844 844 9966 or email helpdesk@landmark.co.uk

## Section 2



#### What are Development Plans?

As well as managing development in your local area through the planning application system, your local authority will produce development plans. These will outline the desired approach to land use and development in the area. The plans will aim to address a wide range of environmental, economic and social needs with the overall aim of sustainable development.

Planning application decisions have to be made in accordance with the policies of the development plan, so these documents are important as they indicate what forms of development might be approved nearby in the years to come.

National guidelines are individually published by the English, Welsh and Scottish governments. These documents outline the government's view on development and planning policy. They will also provide the framework and requirements local authorities will consider to produce the policies for their area.

National legislation is important as this provides the overall strategy for development. Where a local authority local plan is judged to be out-of-date or insufficient national policy may supersede it, or be a material consideration for any application.

### What are Local Plans and Local Development Frameworks?

Local authorities will publish policies and proposals in their development plans.

Older development plans are often known as a Local Plan or Unitary Development Plan (UDP). More recently, after a change in planning legislation in 2004, English authorities started to produce their plans as a series of documents referred to as the Local Development Framework (LDF). An LDF will consist of a series of statutory documents, such as a Core Strategy and Proposals Map. A local authority may also produce a series of non-statutory supplementary planning documents (SPD's) that will provide guidance on specific development topics.

This series of documents may be produced gradually and while new documents are being drafted and approved some policies may be 'saved' from an earlier development plan. These will then be replaced as newer emerging documents are adopted. This means that in some areas older development plans may still be considered relevant alongside newer documents.

In Scotland and Wales Local Development Plans (LDP's) are gradually replacing any older Local Plans and UDP's.

As national legislation changes, local planning authorities may change their approach to creating development plans. For example, the introduction of the 'National Planning Policy Framework' (NPPF) in 2012 has meant that development plans in England are starting to be referred to as Local Plans again, and local authorities are being encouraged to only produce additional supplementary documents where absolutely required.

### Neighbourhood Planning

In England, local communities are now being given an opportunity to shape and inform development plans for their area. Parish councils, town councils, or neighbourhood forums can develop a 'Neighbourhood Plan' to outline the community's aspirations. If approved these neighbourhood plans will then form part of the framework for the area and will be considered by the local planning authority for future planning decisions. There is currently no formal equivalent in Scotland and Wales, but local communities are encouraged to participate in discussions concerning local service delivery.

If you are interested in Neighbourhood Plans in your area we recommend you contact your local authority for more information.



## Summary of Development Plans in Your Area

This section provides an overview of the development plan documents that are relevant to your area. It will clarify which documents we have considered to produce the report. This section will also list any additional documents we have not considered; you may wish to investigate these independently.

### Which Development Plans have we searched?

This report will provide details of development plans published by Local Authorities. We capture plans at 'deposit' stage (when a draft plan is submitted for approval) and again when formally adopted. The following documents within the surrounding area have been captured by us.

Plan Name	Local Authority	Plan Status	Date
Local Plan: Strategy and Sites	Hart District Council, Environmental Services	Submission Draft	18th June 2018
Hart District Local Plan (Replacement) 1996-2006	Hart District Council, Environmental Services	Adopted	23rd April 2002

We will report information taken from maps within these documents if policies and designations are found within the search distances we have used for each section.

Each development plan will also contain detailed explanations of various policies and proposals for the area, some of which are likely to be unmapped and so will not be included in this report.

### Other Documents in your Area

Alongside the main development plans we summarise there can be other documents that have been published that may also be relevant to your area. This may also include plans that are still being prepared, or that have very recently been published, and therefore have not yet been considered by us.

If a document appears on this list it does not necessarily mean that your property is directly affected by the plan, but that your property is considered to be within the area the document covers. These could be documents such as area wide strategic plans or guidance statements. You may wish to research these documents independently.

Plan Name	Local Authority	Plan Status	Adopted Date
Hampshire - Statement of Community Involvement	Hampshire County Council	Adopted	2017
Community Infrastructure Levy (CIL)	Hart District Council, Environmental Services	Under Preparation	Not Supplied
Neighbourhood Plan - Rotherwick	Hart District Council, Environmental Services	Adopted	2016
Neighbourhood Plan - Crookham	Hart District Council, Environmental Services	Under Preparation	Not Supplied
Neighbourhood Plan - Odiham	Hart District Council, Environmental Services	Adopted	2017
Neighbourhood Plan - Hook	Hart District Council, Environmental Services	Under Preparation	Not Supplied
Neighbourhood Plan - Hartley Wintney	Hart District Council, Environmental Services	Under Preparation	Not Supplied
Neighbourhood Plan - Winchfield	Hart District Council, Environmental Services	Adopted	2017
Neighbourhood Plan - Fleet	Hart District Council, Environmental Services	Under Preparation	Not Supplied
Neighbourhood Plan - Dogmersfield	Hart District Council, Environmental Services	Under Preparation	Not Supplied

## Section 2

Plan Name	Local Authority	Plan Status	Adopted Date
Neighbourhood Plan - Crondall	Hart District Council, Environmental Services	Under Preparation	Not Supplied
Neighbourhood Plan - Blackwater and Hawley	Hart District Council, Environmental Services	Under Preparation	Not Supplied
Neighbourhood Plan - Yateley	Hart District Council, Environmental Services	Under Preparation	Not Supplied
Hart - Traveller DPD	Hart District Council, Environmental Services	Under Preparation	Not Supplied
Hampshire - Minerals and Waste Plan	Hampshire County Council	Preparation Planned	Not Supplied
Hart - Local Plan, First Alteration (Replacement 1996 - 2006)	Hart District Council, Environmental Services	Adopted	2006
Hampshire - Minerals & Waste Development Scheme	Hampshire County Council	Adopted	2014
Hart - Local Development Scheme	Hart District Council, Environmental Services	Adopted	2019
Hart - Local Plan Part 2: Development Management & Other Site Allocations	Hart District Council, Environmental Services	Preparation Planned	Not Supplied
Hampshire - Minerals and Waste Plan	Hampshire County Council	Adopted	2013
Hart - Statement of Community Involvement	Hart District Council, Environmental Services	Adopted	2017

### Where can you find these plans?

A local authority will usually publish development plans on their website. The planning policy sections of the relevant local authority websites are listed below. If a plan is not available here you may be able to obtain a copy by contacting the relevant local authority.

Local Authority	Planning Policy Website
Hart District Council	https://www.hart.gov.uk/Current-planning-policy-guidance
South East Regional Assembly, Planning	Not Supplied
Ministry of Housing, Communities and Local Government	Not Supplied
Environment Agency, Head Office	Not Supplied



## Section 2a: Housing and Community

The tables below provide information about the policies and designations within your area that relate to Housing and Community. For example, this could include housing developments, education and health care provision.

### **Recent Plans**

The following tables contain recent plans for your area. We consider recent plans to be documents published since an update to planning legislation in 2004 meant local authorities changed the way they prepare development plans. From these plans, we have found the following designations in your area.

Plan	Local Plan: Strategy and Sites (18th June 2018) Submission Draft		
ID	Description	Policy Detail	Source Map
Not Mapped - (Due to Quality of Source Mapping)	Planning Permissions and Deliverable Site of Over 50 Dwelling	No associated policies	Figure 3 Key Diagram

## Section 2d



## Section 2d: Transport Infrastructure Map

The map below shows policies and designations relating to Transport and Infrastructure in your local area. Further information is provided in the tables that follow.



## Section 2d



## Section 2d: Transport Infrastructure

The tables below provide information about the policies and designations within your area that relate to Transport Infrastructure. For example, this could include public transport, cycling routes and traffic management schemes.

### Older Plans

The following tables contain plans published prior to 2004, or prepared under the pre-2004 approach and then published at a later date. The local authority will be in the process of replacing these plans with newer documents, but even where later plans are available some policies and designations from within the below plans may be 'saved' and still relevant. From these plans, we have found the following designations in your area.

Plan	Hart District Local Plan (Replacement) 1996-2006 (23rd April 2002) Adopted				
ID	Description	Policy Detail	Source Map		
10	Outside Settlement Boundaries : Transportation	T14: Transport And Development	Proposals Map		
10	Outside Settlement Boundaries : Transportation	T15: Development Requiring New Or Improved Access	Proposals Map		
10	Outside Settlement Boundaries : Transportation	T1: Integrated Transport Network	Proposals Map		
10	Outside Settlement Boundaries : Transportation	T2: Public Transport: General	Proposals Map		
10	Outside Settlement Boundaries : Transportation	T5: Highways Network	Proposals Map		

### Next Steps

If you are interested in the potential impact of the HS2 or Crossrail routes on your property we recommend that you purchase an Argyll Energy & Infrastructure Report. This report has been produced to specifically consider the impacts of these types of development.

If you would like more information please contact your Search Provider or our Customer Services Team on 0844 844 9966 or email helpdesk@landmark.co.uk.

## Section 2e



## Section 2e: Heritage and Open Environment Map

The map below shows policies and designations relating to Heritage and the Open environment in your local area. Further information is provided in the tables that follow.





## Section 2e: Heritage and Open Environment

The tables below provide information about the policies and designations within your area that relate to Heritage and the Open environment. For example, this could include conservation areas, the Green Belt and Areas of Outstanding Natural Beauty (AONB's). Specially designated heritage areas, or areas with heritage polices, can sometimes have associated development restrictions or conditions. There can also be restrictions to development if you live near a site with an environmental designation. These restrictions can be of value to residents as they often aim to enhance and preserve the character of the area. However, if you are planning to alter or develop your property in the future it would be prudent to check any impacts.

### Older Plans

The following documents are plans that were published prior to 2004, or were prepared under the pre-2004 approach and then published at a later date. The local authority will be in the process of replacing these plans with newer documents, but even where later plans are available some policies and designations from within the below plans may be 'saved' and still relevant. From these plans, we have found the following designations in your area.

Plan	Hart District Local Plan (Replacement) 1996-2006 (23rd April 2002) Adopted			
ID	Description	Policy Detail	Source Map	
12	Outside Settlement Boundaries : Conservation	CON13: Conservation Areas: General Policy	Proposals Map	
11	Outside Settlement Boundaries : Rural Economy	RUR10: Telecommunications	Proposals Map	
11	Outside Settlement Boundaries : Rural Economy	RUR11: Agricultural Development	Proposals Map	
11	Outside Settlement Boundaries : Rural Economy	RUR12: Business In Rural Settlements	Proposals Map	
11	Outside Settlement Boundaries : Rural Economy	RUR13: Business In Open Countryside (Exceptions)	Proposals Map	
11	Outside Settlement Boundaries : Rural Economy	RUR14: Business On Edge Of Settlements (Local Needs Exceptions)	Proposals Map	
11	Outside Settlement Boundaries : Rural Economy	RUR15: Expansion Of Existing Lawful Employment Uses	Proposals Map	
11	Outside Settlement Boundaries : Rural Economy	RUR16: Loss Of Employment Uses	Proposals Map	
11	Outside Settlement Boundaries : Rural Economy	RUR17: Protection Of Rural Shops And Post Offices	Proposals Map	
11	Outside Settlement Boundaries : Rural Economy	RUR18: Small-Scale Shopping Development	Proposals Map	
11	Outside Settlement Boundaries : Rural Economy	RUR19: Garden Centres And Farm Shops	Proposals Map	
11	Outside Settlement Boundaries : Rural Economy	RUR20: Housing In Rural Settlements	Proposals Map	
11	Outside Settlement Boundaries : Rural Economy	RUR21: Affordable Housing: Proportion Of New Development	Proposals Map	

# Section 2e

ID	Description	Policy Detail	Source Map
11	Outside Settlement Boundaries : Rural Economy	RUR22: Affordable Housing: Exceptions Policy	Proposals Map
11	Outside Settlement Boundaries : Rural Economy	RUR23: Replacement Of Existing Dwellings	Proposals Map
11	Outside Settlement Boundaries : Rural Economy	RUR24: Renovation And Extension Of Existing Dwellings	Proposals Map
11	Outside Settlement Boundaries : Rural Economy	RUR25: Staff Dwellings Associated With Institutions	Proposals Map
11	Outside Settlement Boundaries : Rural Economy	RUR26: New Dwellings For Agricultural Occupation	Proposals Map
11	Outside Settlement Boundaries : Rural Economy	RUR27: New Dwellings For Agricultural Retail Outlets	Proposals Map
11	Outside Settlement Boundaries : Rural Economy	RUR28: New Dwellings For Horse Related Developments	Proposals Map
11	Outside Settlement Boundaries : Rural Economy	RUR29: Formal Recreation Facilities	Proposals Map
11	Outside Settlement Boundaries : Rural Economy	RUR2: Development In Open Countryside: General	Proposals Map
11	Outside Settlement Boundaries : Rural Economy	RUR30: Informal Recreation Facilities	Proposals Map
11	Outside Settlement Boundaries : Rural Economy	RUR31: Blackwater Valley	Proposals Map
11	Outside Settlement Boundaries : Rural Economy	RUR32: Basingstoke Canal	Proposals Map
11	Outside Settlement Boundaries : Rural Economy	RUR33: Camping And Caravanning	Proposals Map
11	Outside Settlement Boundaries : Rural Economy	RUR34: Horse Related Development	Proposals Map
11	Outside Settlement Boundaries : Rural Economy	RUR35: Social Infrastructure And Services (Permissive)	Proposals Map
11	Outside Settlement Boundaries : Rural Economy	RUR36: Motor Sports: Exceptions	Proposals Map
11	Outside Settlement Boundaries : Rural Economy	RUR37: Use Of Dwellings For Business	Proposals Map
11	Outside Settlement Boundaries : Rural Economy	RUR38: Specified Sites	Proposals Map
11	Outside Settlement Boundaries : Rural Economy	RUR3: Development In Open Countryside: Control	Proposals Map
11	Outside Settlement Boundaries : Rural Economy	RUR4: Re-Use Of Rural Buildings: General	Proposals Map
11	Outside Settlement Boundaries : Rural Economy	RUR5: Re-Use Of Rural Buildings: Residential	Proposals Map
11	Outside Settlement Boundaries : Rural Economy	RUR6: Large Houses In The Countryside: Conversions	Proposals Map

# Section 2e

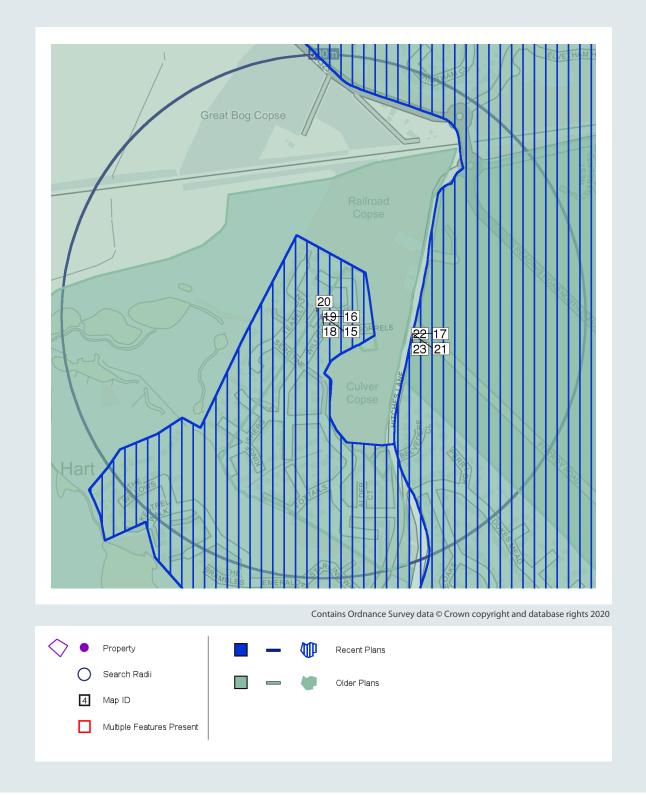
ID	Description	Policy Detail	Source Map
11	Outside Settlement Boundaries : Rural Economy	RUR7: New Buildings In The Grounds Of Large House Conversions	Proposals Map
11	Outside Settlement Boundaries : Rural Economy	RUR8: Advertisements In The Countryside	Proposals Map
11	Outside Settlement Boundaries : Rural Economy	RUR9: Roadside Facilities	Proposals Map
12	Outside Settlement Boundaries : Conservation	CON4: Nature Conservation: Replacement And Habitats	Proposals Map
12	Outside Settlement Boundaries : Conservation	CON5: Nature Conservation: Species Protected By Law	Proposals Map
12	Outside Settlement Boundaries : Conservation	CON6: Heathlands	Proposals Map
12	Outside Settlement Boundaries : Conservation	CON7: Riverine Environments	Proposals Map
12	Outside Settlement Boundaries : Conservation	CON8: Trees, Woodlands And Hedgerows: Amenity Value	Proposals Map
12	Outside Settlement Boundaries : Conservation	CON9: Agricultural Land	Proposals Map
13	Landscape Character Area	GEN3: General Policy For Landscape Character Areas	Proposals Map
14	Riverine Environments	CON7: Riverine Environments	Proposals Map

## Section 2f



## Section 2f: Other Sites Map

The map below shows policies and designations relating to 'Other Sites' in your local area. Further information is provided in the tables that follow.





## Section 2f: Other Sites and Boundaries

The tables below provide information about the policies and designations within your area that relate to 'Other Sites'. This includes areas that have been identified for mixed use, or for more general development and regeneration.

This section also provides details of any designations in your area we have captured as 'boundaries'. These are designations indicating the limits of a particular defined area. For example, a settlement boundary will generally show the area that, for the purpose of the development plan, forms a particular settlement (e.g. a town). This might be used when forming or explaining policies, eg. policies could reference that development within a settlement boundary may be preferred over development outside a settlement boundary.

### **Recent Plans**

The following tables contain recent plans for your area. We consider recent plans to be documents published since an update to planning legislation in 2004 meant local authorities changed the way they prepare development plans. From these plans, we have found the following designations in your area.

Plan	Local Plan: Strategy and Sites (18th June 2018) Submission Draft			
ID	Description Policy Detail Source Map			
17	Existing Settlement Policy Boundary	No associated policies	Fleet Settlement Policy Boundary	
15, 16	Proposed Extension to Settlement Policy Boundary	No associated policies	Fleet Settlement Policy Boundary	
Not Mapped - (Due to Quality of Source Mapping)	Main Urban Area	No associated policies	Figure 2 Hart's Settlement Hierarchy	

### Older Plans

The following tables contain plans published prior to 2004, or prepared under the pre-2004 approach and then published at a later date. The local authority will be in the process of replacing these plans with newer documents, but even where later plans are available some policies and designations from within the below plans may be 'saved' and still relevant. From these plans, we have found the following designations in your area.

Plan	Hart District Local Plan (Replacement) 1996-2006 (23rd April 2002) Adopted				
ID	Description	Policy Detail	Source Map		
19	Specific Proposal Area	DEV23: West Of Hitches Lane: Reserve Site (Housing)	Proposals Map		
18	Outside Settlement Boundaries : General	GEN10: Renewable Energy	Proposals Map		
18	Outside Settlement Boundaries : General	GEN11: Areas Affected By Flooding Or Poor Drainage	Proposals Map		
18	Outside Settlement Boundaries : General	GEN12: Design Against Crime	Proposals Map		
18	Outside Settlement Boundaries : General	GEN1: General Policy For Development	Proposals Map		
18	Outside Settlement Boundaries : General	GEN2: General Policy For Changes Of Use	Proposals Map		
18	Outside Settlement Boundaries : General	GEN3: General Policy For Landscape Character Areas	Proposals Map		

# Section 2f

ID	Description	Policy Detail	Source Map
18	Outside Settlement Boundaries : General	GEN4: General Design Policy	Proposals Map
18	Outside Settlement Boundaries : General	GEN5: Proposals For Provision Of Infrastructure Or Utilities	Proposals Map
18	Outside Settlement Boundaries : General	GEN6: Policy For Noisy/Un- Neighbourly Developments	Proposals Map
18	Outside Settlement Boundaries : General	GEN7: Policy For Noise-Sensitive Developments	Proposals Map
18	Outside Settlement Boundaries : General	GEN8: Pollution	Proposals Map
18	Outside Settlement Boundaries : General	GEN9: Contaminated Land	Proposals Map
20	Specific Proposal Area	DEV5: Hitches Lane, Fleet: Leisure	Proposals Map
21	Inset Boundary	No associated policies	Inset Map 10 : Fleet
22	Settlement Boundary	No associated policies	Inset Map 10 : Fleet
23	Proposal Area	URB18: North Fleet Conservation Area	Inset Map 10 : Fleet

## Section 3



## **Understanding This Section**

In this section we have summarised some information about the local area to give you an overview of your neighbourhood. This includes information about the type of housing and people you might find in your vicinity. We also provide information about the key services and facilities nearby that may be useful to you when you move into your new home.

### Section Overview



#### Section 3a: Rights of Way

The Ordnance Survey map in this section shows rights of way in your area. A 'right of way' is the legal right to use a specified route through grounds, or across property, that belongs to someone else.



### Section 3b: Housing

This section provides general information about the ownership, type and average prices of property in your neighbourhood. This section will also show the Council Tax bands for your area.



### Section 3c: Population

This section shows the age, education and occupation profiles of people within your local community.



#### Section 3d: Education

This section identifies educational establishments in your area. A map will show the school locations and further details are included in tables that follow.

### Section This section

#### Section 3e: Amenities

This section identifies the nearest useful facilities and services in your neighbourhood. This includes a wide range of amenities from doctors to supermarkets.

## Next Steps

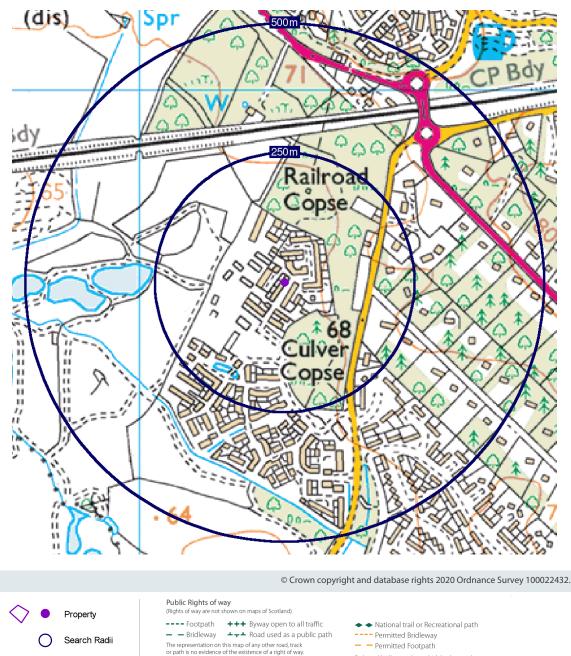
For further information you can visit the web links provided throughout this section. For help with the report contact our customer service team on 0844 844 9966 or helpdesk@landmark.co.uk

## Section 3a



## Section 3a: Rights of Way Map

The map below shows the existing public footpaths, bridleways and byways identified on Ordnance Survey 1:25000 mapping.



Full list of symbols is shown in the User Guide.

• • • Other routes with public access

The exact nature of the rights on these routes and the existence of any restrictions may be checked with the local highway authority. Alignments are based on the best information available.

Other Public Access

UUU Permitted Bridleway coincident with a right of way. •• Mos Selected cycle route off and on road.

## Section 3b



### Section 3b: Housing

The information below provides an overview of housing statistics for the nearby area.

### Council Tax

The table below shows you the Council Tax Bands for your Local Authority. You can visit www.voa.gov.uk to establish the council tax band of your property.

#### Local Authority: Hart District Council

-	Tax Band	Band A	Band B	Band C	Band D	Band E	Band F	Band G	Band H
L	_ocal Cost	£1172	£1367	£1562	£1757	£2148	£2538	£2929	£3515

© Crown Copyright material is reproduced with the permission of the Controller of HMSO and Queen's Printer for Scotland

### Housing Market

The pie chart below provides an indication of the types of home ownership likely in GU51 5BP.



Housing Type

The pie chart below provides an indication of the types of housing likely in GU51 5BP.



### Average Property Price

The average property price in GU51 5BP is :

### £353207 - £402607

The average price bands are calculated by EuroDirect using the latest available data from Her Majesty's Land Registry. They represent a snapshot in time as at the most recent date. Please note, where a postcode comprises less than 16 addresses the information is derived from the wider postcode sector.

© CallCredit Marketing Limited

## Section 3c



### Section 3c: Population

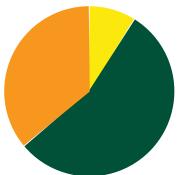
The information below provides an overview of the local community.

### Qualifications

The pie chart below shows the level of qualification attained by people in your area.



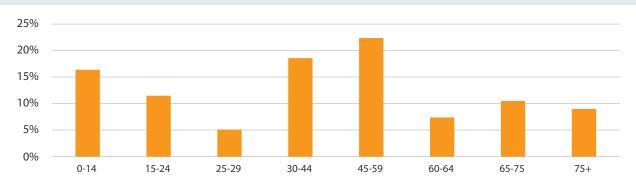
No Qualifications includes people with an education level below GCSE Lower Level Qualifications includes people educated to at least a GCSE level Higher Level Qualifications defines people educated to at least a University level



Contains public sector information licensed under the Open Government Licence v3.0

### Age

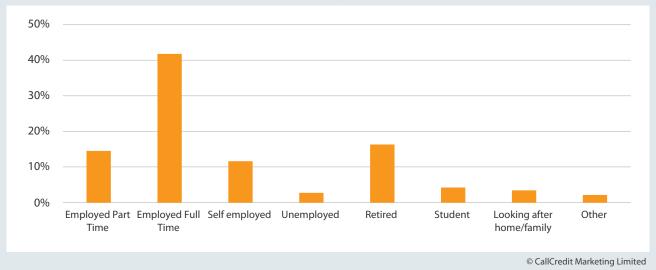
The graph below provides an indication of the age profile likely in GU51 5BP.



© CallCredit Marketing Limited

### Occupation

The graph below provides an indication of the occupation profile likely in GU51 5BP.



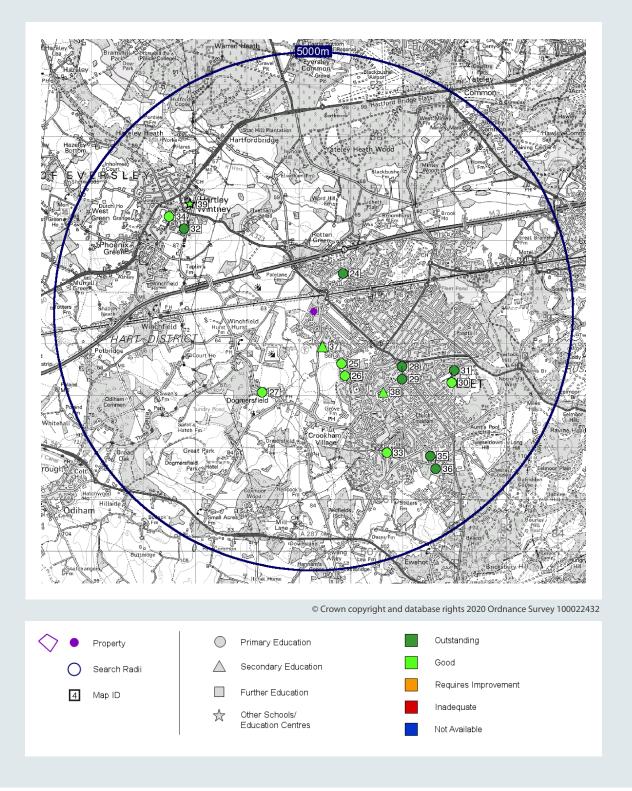
Landmark Information Group // Landmark Planning 29

## Section 3d



## Section 3d: Education Map

The map below shows schools up to 5 km from the property. Details of the schools are listed in the tables that follow.





## Section 3d: Education

The table below provides further details of schools within 5 km of the property.

### Primary Education

ID	Name and Address	School Type	Inspection Result
24	Elvetham Heath Primary School, GU51 1DP	Community school	Outstanding
25	Tavistock Infant School, GU51 4EB	Community school	Good
26	All Saints Church of England Aided Junior School, GU51 5AJ	Voluntary aided school	Good
27	Dogmersfield Church of England Primary School, RG27 8SS	Voluntary aided school	Good
28	Heatherside Infant School, GU52 7TH	Community school	Outstanding
29	Heatherside Junior School, GU52 7TH	Community school	Outstanding
30	Velmead Junior School, GU52 7LG	Community school	Good
31	Fleet Infant School, GU52 7LQ	Community school	Outstanding
32	Oakwood Infant School, RG27 8DY	Community school	Outstanding
33	Crookham Church of England Aided Infant School, GU52 6PU	Voluntary aided school	Good
34	Greenfields Junior School, RG27 8DQ	Community school	Good
35	Church Crookham Junior School, GU52 8BN	Community school	Outstanding
36	Tweseldown Infant School, GU52 8BW	Community school	Outstanding

#### Secondary Education

ID	Name and Address	School Type	Inspection Result
37	Calthorpe Park School, GU51 5JA	Community school	Good
38	Court Moor School, GU52 7RY	Community school	Good

### Further Education

No schools found

### Other Schools and Education Centres

These are other educational facilities with OFSTED ratings. This could include some independents schools and special schools.

ID	Name and Address	School Type	Inspection Result
39	Grey House Preparatory School, RG27 8PW	Independent	Good

The school admission process can vary depending on the individual school or Local Authority. For general information about selecting and applying for school places please visit www.gov.uk/schools-admissions. Your local council will also be able to provide further advice about the process in your area.

We do not currently hold inspection results for establishments in Scotland, but these are available at www.educationscotland.gov.uk.

Most schools are only inspected every few years. If you would like to investigate ratings and read the full inspection reports these are available at www.ofsted.gov.uk (England), www.estyn.gov.uk (Wales) or www.educationscotland.gov.uk (Scotland).

## Section 3e



## Section 3e: Amenities

This section provides the location of key facilities near to your property.

### Where Is The Nearest...?

Post Box	Letter Box - Fitzroy Road, GU51	510m SE
Post Office	Post Office (Fleet) - 229, Fleet Road, Fleet, GU51 3HH	1.7km E
Hospital	Fleet Hospital - Church Road, Fleet, GU51 4LZ	1.1km E
Cash Machine	Cash Machine (NoteMachine Ltd) - Elvetham Heath Way, Elvetham Heath, Fleet, GU51 1HA	769m NE
Convenience Store	Morrisons Convenience - Elvetham Heath, Fleet, GU51 1HA	846m NE
PayPoint	Martin's - 229, Fleet Road, Fleet, GU51 3BN	1.7km E
Library	Fleet Library - Fleet Library 236 Oatsheaf Parade, Fleet Road, Fleet, GU51 4BX	1.5km SE
Cinema	Vue Cinemas - Kingsmead Shopping Centre, Queensmead, Farnborough, GU14 7SR	7.7km E
Recycling Centre	Camberley Community Recycling Centre - GU15	8.7km NE
Petrol Station	Morrisons Petrol Station - Morrisons Petrol Station, Elvetham Heath Way, Fleet, GU51 1HA	883m NE
Bus Stop	Bus Stop (Elvetham Road) - GU51	357m NE
Railway Station	Fleet Rail Station - GU51	2.4km E

### Facilities In The Local Area

The tables below show useful facilities within 5km of your property. Up to 3 features will be listed for each category.

### Healthcare

#### Doctors

Name	Address
Fleet Medical Centre	Church Road, Fleet, GU51 4PE
Branksomewood Practice	Branksomewood Road, Fleet, GU51 4JX
Richmond Surgery	Richmond Close, Fleet, GU52 7US

### Dentists

Name	Address
Heath Dental Suite	Church Road, Fleet, GU51 4PE
Hart Dental	223, Fleet Road, Fleet, GU51 3BN
Fleet Dental Centre	37, Reading Road South, Fleet, GU52 7QP

### Chemists

Name	Address
Morrisons Pharmacy	Elvetham Heath Way, Fleet, GU51 1GY
Lloyds Pharmacy	Church Road, Fleet, GU51 4PE
Lloyds Pharmacy	Branksomewood Road, Fleet, GU51 4JX

## Veterinary Clinics

Name	Address
Burnside Animal Rehabilitation Centre Ltd	41, Connaught Road, Fleet, GU51 3LR
Ashworth Vets	1, Courtmoor Avenue, Fleet, GU52 7UE
Ancells Veterinary Centre	1, Falkners Close, Fleet, GU51 2XF

## Section 3e

### Eating and Drinking

Restaurants
-------------

Name	Address
Welcome Break (Fleet)	M3, Fleet Services, Fleet, GU51 1AA
Chopstix Noodle Bar	M3 Services, Fleet Services, Fleet, GU51 1AA
Gulshan of Fleet	264-266 Oatsheaf Parade, Fleet Road, Fleet, GU51 4BX

### Cafés and Snack Bars

Name	Address
Starbucks Coffee Co UK Ltd	M3 Services, Fleet Services, Fleet, GU51 1AA
Starbucks Coffee Co UK Ltd	Victoria House 178-180, Fleet Road, Fleet, GU51 4DA
Caffe Fratelli	261, Fleet Road, Fleet, GU51 3BN

#### Pubs Bars and Inns

Name	Address
De Havilland Arms	The Key, Fleet, GU51 1HA
The Oat Sheaf	2, Crookham Road, Fleet, GU51 5DR
The Prince Arthur	238 Oatsheaf Parade, Fleet Road, Fleet, GU51 4BX

### Fast Food Outlets

Name	Address
Burger King Ltd	M3 Services, Fleet Services, Fleet, GU51 1AA
McDonald's Restaurant	M3 Services, Fleet Services, Fleet, GU51 1AA
K F C Ltd	M3 Services, Fleet Services, Fleet, GU51 1AA

### Retail Outlets

#### Convenience and General Stores

Name	Address
Morrisons Convenience	Elvetham Heath, Fleet, GU51 1HA
W M Morrisons Plc	Elvetham Heath Way, Elvetham Heath, Fleet, GU51 1GY
Fleet M W S A Southbound 0785	M3 Southbound, Fleet, GU51 1AA

### Shopping Centres & Retail Parks

Name	Address
Hart Shopping Centre	4-5, The Hart Centre, Fleet, GU51 3LA

### Supermarkets

Name	Address
W M Morrisons Plc	Elvetham Heath, Fleet, GU51 1GY
Waitrose	M3 Motorway, Junction 4a-5, Fleet, GU51 1AA
Sainsbury's	116-122, Fleet Road, Fleet, GU51 4BE

### **DIY Stores**

Name	Address
Astek Home Improvements	20, Tunworth Close, Fleet, GU51 1DY
The Window Factory	246 Oatsheaf Parade, Fleet Road, Fleet, GU51 4BX
Fascia Soffit Gutter Quotations Fleet	Unit B Branksome Chambers, Branksomewood Road, Fleet, GU51 4JS

#### Garden Centres

Name	Address
Robert Dyas Ltd	26-27, The Hart Centre, Fleet, GU51 3LA
Gilbert Evans	Sentinel House, Harvest Crescent, Fleet, GU51 2UZ
Peacocks Garden Nursery	Farnham Road, Ewshot, Farnham, GU10 5BB

## Section 3e

### Sports and Leisure Facilities

### Golf Ranges, Courses, Clubs and Professionals

Name	Address
North Hants Golf Club	Minley Road, Fleet, GU51 1RF
Hartley Wintney Golf Club	The Bungalow Golf Club, Park Corner Road, Hartley Wintney, Hook, RG27 8PT
Bowenhurst Golf Centre Ltd	Finns Industrial Park, Mill Lane, Crondall, Farnham, GU10 5RX

### Sports Grounds, Stadia and Pitches

Name	Address
Playing Field	GU51
Cricket Ground	GU51
Football Ground	GU51

#### Gyms, Sports Halls and Leisure Centres

Name	Address
Hart Leisure Centre	Emerald Avenue, Fleet, GU51 5EE
Sports Court	GU51
Sports Court	GU51

### Playgrounds

Name	Address
Play Area	GU51
Playground	GU51
Playground	GU51

PointX © Database Right/Copyright

## **Useful Information and Contacts**

Please see below the contact details of all those referred to within this report. For all other queries please contact:

#### Landmark Information Group

Imperium Imperial Way Reading RG2 0TD If you require assistance please contact our customer services team on:

## 0844 844 9966

or by email at: helpdesk@landmark.co.uk

Contact	Name	Address	Contact Details
1	Environmental Services Hart District Council	Civic Offices Harlington Way Fleet Hampshire GU13 8AE	<b>T:</b> 01252 622122 <b>F:</b> 01252 626886 <b>W:</b> www.hart.gov.uk
2	Rushmoor Borough Council	Council Offices Farnborough Road Farnborough Hampshire GU14 7JU	<b>T:</b> 01252 516222 <b>F:</b> 01252 524017 <b>W:</b> www.rushmoor.gov.uk

### Landmark Standard Terms and Conditions

Full Terms and Conditions can be found on the following link: <u>http://www.landmarkinfo.co.uk/Terms/Show/534</u> If you experience difficulties accessing our Terms and Conditions, please copy and paste the link directly into your browser, you will then be able to access our Terms and Conditions from there. Should you still experience difficulties, please telephone our Customer Service Team on 0844 844 9966.

© Landmark Information Group and/or its Data Suppliers 2020

Landmark works in association with:





Conveyancing Information Executive



## **Consumer Protection**



### Important Consumer Protection Information

This search has been produced by Landmark Information Group Ltd, Imperium, Imperial Way, Reading, Berkshire, RG2 0TD

Tel: 0844 844 9966 Fax: 0844 844 9980 Email: helpdesk@landmark.co.uk

Landmark adheres to the Conveyancing Information Executive (CIE) standards.

### The Standards:

- Conveyancing Information Executive Members shall act in a professional and honest manner at all times in line with the Conveyancing Information Executive Standards and carry out the delivery of the Search with integrity and due care and skill.
- Compliance with the Conveyancing Information Executive Standards will be a condition within the Conveyancing Information Executive Member's Terms and Conditions.
- Conveyancing Information Executive Members will promote the benefits of and deliver the Search to the agreed standards and in the best interests of the customer and associated parties.
- The standards can be seen here: http://www.conveyinfoexec.com

### Complaints

If you have a query or complaint about your search, you should raise it directly with the search firm, and if appropriate ask for any complaint to be considered under their formal internal complaints procedure. If you remain dissatisfied with the firm's final response, after your complaint has been formally considered, or if the firm has exceeded the response timescales, you may refer your complaint for consideration under The Property Ombudsman scheme (TPOs). The Ombudsman can award up to £5,000 to you if the Ombudsman finds that you have suffered actual financial loss and/or aggravation, distress or inconvenience as a result of your search provider failing to keep to the Standards.

Please note that all queries or complaints regarding your search should be directed to your search provider in the first instance, not to TPO.

TPOs Contact Details:

The Property Ombudsman scheme Milford House 43-55 Milford Street Salisbury Wiltshire SP1 2BP

Tel: 01722 333306 Fax: 01722 332296 Website: www.tpos.co.uk Email: admin@tpos.co.uk

## **Consumer Protection**



### **Complaints Procedure**

If you want to make a complaint, we will:

- Acknowledge it within 5 working days of receipt.
- Normally deal with it fully and provide a final response, in writing, within 20 working days of receipt.
- Keep you informed by letter, telephone or e-mail, as you prefer, if we need more time.
- Provide a final response, in writing, at the latest within 40 working days of receipt.
- Liaise, at your request, with anyone acting formally on your behalf.

Complaints should be sent to:

Customer Relationships Manager Landmark Information Imperium Imperial Way Reading RG2 0TD

Tel: 0844 844 9966 Email: helpdesk@landmark.co.uk Fax: 0844 844 9980

If you are not satisfied with our final response, or if we exceed the response timescales, you may refer the complaint to The Property Ombudsman Scheme (TPOs):

Tel: 01722 333306 Email: admin@tpos.co.uk

We will co-operate fully with the Ombudsman during an investigation and comply with his final decision.